

#### ABOUT THE COMPANY





CHIRAK Tour Operator. We are a company over two decades of experience in the incoming tourism in Chile. Modern, dynamic and multidisciplinary.

Our mission is "To make every trip an unforgettable experience in Chile and reach the expectations for everyone".

We advise all our clients from the knowledge of the destinations and the personal experience, offering "CHILE" in a combination with the principal touristic destinations in Peru, Bolivia and Argentina.

We represent to Gray Line in Chile. We serve passengers from all five continents, under the quality and professionalism of Gray Line World Wide.



#### **INCENTIVES**

CHILE has a first class infrastructure and a stability in economy and politics terms that has generated high levels of reliability, making it a perfect destination for tourism INCENTIVES.

We know the needs of our customers so that we have an area dedicated to care Groups Incentives & Congresses.

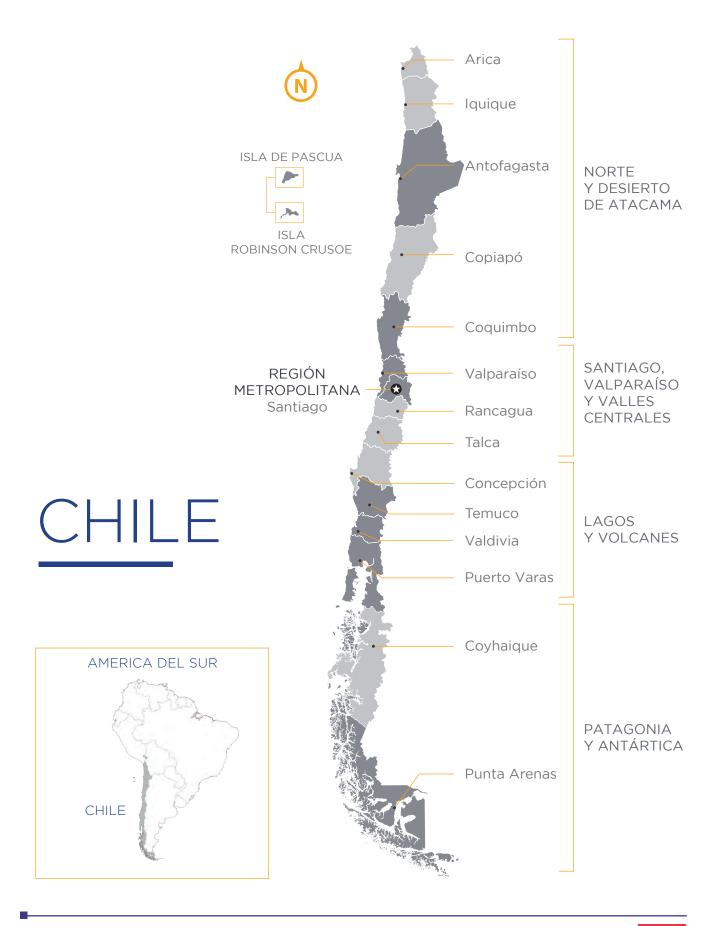
WE DESIGN TRAVEL INCENTIVE LEAVING BEHIND THE USUAL MEETING ROOM CHANGING IT FOR A RELAXED, MAJESTIC AND NATURAL ENVIRONMENT, WHERE NOTHING LET TO CHANCE.






# 10 REASONS TO VISIT CHILE

- 1- ATACAMA, THE DRIEST DESSERT IN THE WORLD.
- 2- THE CLEAREST SKY OF THE SOUTHERN HEMISPHERE TO OBSERVE STARS
- 3- SKI AT THE MAGNIFICENT ANDES MOUNTAINS.
- 4- MORE THAN 270 HOT SPRINGS.
- 5- EASTER ISLAND, declared as a World Heritage Site by UNESCO.
- 6- TORRES DEL PAINE NATIONAL PARK, elected as the 8th World Wonder.
- 7-13 WINE VALLEYS, worldwide recognized.
- 8- VALPARAISO, declared as a World Heritage Site by UNESCO.
- 9-16 CHURCHES IN CHILOE, all of them declared as a World Heritage by UNESCO.
- 10- PENGUINS AND WHALES, fauna watching that surprises for it's adaption.







### SAN PEDRO DE ATACAMA -

San Pedro de Atacama has earned a worldwide fame because of it tourist offer and first level infrastructure, always maintaining the idiosyncrasy of their people immersed in an stunning scene.

Located to 120 kms from Calama, San Pedro de Atacama is a land of indigenous ethnics groups dedicated to agriculture and tourism, main activities in this area. In the Atacama Desert, sensations increase due to the wonderful and different Altiplanic landscapes.











### ATACAMA DESERT THE DRIEST DESERT IN THE WORLD.

- "THE FLOWERING DESERT" IN ATACAMA OFTEN LASTS 4 MONTHS.
- THE TIRANA FESTIVAL is one of the most important religious events in Chile.
- AYMARA ANCIENT CULTURES LIVES IN THE ALTIPLANO.
- THE CLEAREST SKY OF THE SOUTHERN HEMISPHERE FOR STARGAZING.
- ASTRONOMICAL TOURISM: Chile has 42 astronomical observatories, 14 of them are for tourism purposes.









### EASTER ISLAND

Declared as a World Heritage by UNESCO in 1995.

Rapa Nui National Park occupies almost the half of the island and it

was declared Heritage for protecting natural areas and cultural richness.











#### THE MYSTERY OF THE

### MOAI

Mysterious sculptures, there are more than 600 pieces distributed around the island, most of them sculpted in the quarry of the Rano Raraku Volcano.

Huge statues, some of them with more than eight meters high.

Easter Island has been mapped more than 7 kilometers of lava underground galleries. It is one of the most extensive caves on earth.







# SKIING AT THE ANDES MOUNTAIN





Just 40 minutes from Santiago, you can find first level ski centers with a wide hotel facilities variety, restaurants, ski rentals and ski slopes for all levels.

## CONFERENCES & CONVENTIONS

Santiago has convention centers and first level hotel industry with more than 14.500 rooms in the urban radius.

### ROUTE CHILEAN VALLEYS


Chile has 13 wine valleys, all of them with excursions to learn the history, the elaboration process of every grape and the possibility to taste the perfect combination of food and wine named wine pairing.

Casablanca Valley was selected as one of the World Capitals of Wine Capital by the network of capitals and important vineyards











# VIÑA DEL MAR & VALPARAÍSO


Well known for its colorful houses located in the hills with an ocean view.

A bohemian city declared World Heritage Site by UNESCO. We can

find beaches and unmissable museums of Pablo Neruda in Isla Negra and Valparaiso.











# THE CHILEAN SOUTH AREA IS A GREAT SCENIC BEAUTY ZONE

Its abundant nature makes this area a beautiful place. More than 30 natural monuments and national parks.

Huilo Huilo Biological Reserve, Vicente Pérez Rosales National Park, Conguillo National Park, among others. SKIING IN THE MIDDLE OF NATURE There is nothing better than skiing between ancient forests.

Or do you prefer skiing in a Volcano getting delighted with stunning views of rivers and lakes? In this area ski is for everyone. There are excellent ski centers that will put you in contact with nature.

### LACUSTRINE CITIES

The harmony between a diversity of landscapes and a slow pace of life.

The climate is generally wet and rains are especially plentiful on the coast and in the mountain area.

In this area La Cordillera de los Andes becomes in a successions of spectaculars volcanoes, ancient forest and clear lakes.

• HOTS SPRINGS. The South of Chile has the highest hot springs concentration in South America.











### THE ROUTE OF CHURCHS IN CHILOÉ

The geography of the Chiloé Island is compose by farms, ocean and forests. With a unique culture, reflected in their constructions, gastronomy, mythology and the hospitality of their people who are a mix of Spanish settlers and Huilliche people.

The palafitos are houses constructed with piles over the sea, and they are one of the great attractions of Chiloé.

The Island of Chiloé has a hundred of churches, all of them constructed since the 18th century in wood and without nails.

- 16 CHURCHES IN CHILOÉ were declared World Heritages by UNESCO.
- WILD NATURE IN CHILOÉ, where you can see penguins, seabirds, sea otters and dolphins watching. On the Northeastern Coast of Chiloé is the largest concentration of Blue Whales of the Southern Hemisphere.











### IN THE MIDDLE OF IMPRESSIVE GLACIERS

The Glaciers are amazing natural constructions: Its irregular structures and colors that change from transparent, white and bluish, in addition of the breathtaking sound when ice pieces are detached.

The Patagonia is the third largest expanse of ice in the world.

In Chile, Patagonia is divided in Campos de Hielo Norte and Campos de Hielo Sur (north and south ice fields). With an ice extension of 21.000 kms2, , it amazes for its awesome and millenary presence.

Campos de Hielo Sur Glaciers, Pio XI is located inside Bernardo O'Higgins National Park, the largest in the Southern Hemisphere (265 kms2), excluding the Antarctica.

O'Higgins Glacier, located in O'Higgins Lake, where The "'Carretera Austral" ends, and the Glaciers Tyndall and Grey can be seen in Torres del Paine National Park.

### NORTH OF PATAGONIA

#### CAPILLAS DE MÁRMOL

Declared a Nature Sanctuary, located in General Carrera Lake, it is a group of islands and small islets of marble. They are strange formations that express the aesthetic perfection of nature.

### QUEULAT PARK "WATERFALLS SOUNDS"

The Ventisquero Colgante Glacier and the coastal temperate rainforest becomes in the perfect retreat for the fauna and flora.

Located in Aysén area, south of Chaitén, and 165 kms to the north of Coyhaique













### SOUTH OF PATAGONIA

#### TORRES DEL PAINE NATIONAL PARK

Torres del Paine National Park is one of the most amazing destination of the Chilean geography.

Declared a World Biosphere Reserve, by UNESCO in 1978, in addition selected as the 8th WONDER OF THE WORLD.

It is a protected area of 227.000 hectares. It has lakes, glaciers, rivers, waterfalls, forests and its particular granite towers, which have positioned Chile as one of the most important natural destinations on earth.

#### PENGUINS & WHALES

Marvelous landscapes, with a large variety of fauna that surprise for its adaptation to live in an inhospitable environment, ideal for watching and photography.

From November to March, weather conditions are optimal.

